STATES OF JERSEY



ISLAND PLAN 2011: REVISED DRAFT REVISION – APPROVAL (P.37/2014) – SIXTH AMENDMENT

Lodged au Greffe on 6th May 2014 by Deputy J.H. Young of St. Brelade

STATES GREFFE

PAGE 2 –

After the words "the revised draft revision to the Island Plan 2011" insert the words -

"except that the following additional revisions shall be made to the Island Plan 2011 in addition to the Minister's draft Revision –

- (a) in the preamble to the Shoreline Policy (page 139), after paragraph 4.98, insert the following additional paragraphs (and renumber subsequent paragraphs as required)
 - '4.99 St. Brelade's Bay is generally regarded as one of the most beautiful natural bays in the Island. Successive development plans have sought to retain and protect its natural beauty and character whilst recognising its role as an attractive place for tourists and Islanders to visit and as a place to stay and live. Development affecting the coastal strip of this bay, as defined by the Shoreline Zone, has the potential to affect the special character of the whole bay.
 - 4.100 Particular care is, therefore, required to ensure that the redevelopment of existing buildings, involving their demolition and replacement; and/or the extension of existing buildings, does not seriously harm the character of St. Brelade's Bay. Accordingly, replacement buildings here should generally not be larger than that being replaced: in the case of tourism accommodation coming out of this use there is the possibility of reducing the visual impact of these often large buildings by some or all of: a reduced visual scale, mass and volume of a building, particularly where existing buildings are large; more sensitive and sympathetic siting and design; materials, colours and finishes more sensitive to the character area. The design and scale of any extension in this part of the bay should remain subservient to the existing building and should not disproportionately increase its size. The cumulative enlargement of buildings over time will be also be a material consideration.':
- (b) in Policy BE4 (Shoreline Zone) (page 140) after the words
 '3. development which adversely affects public access to and along the coastline and seafront.' insert the words –

'Within the Shoreline Zone for St. Brelade's Bay, the following forms of development will not normally be approved:

4. the redevelopment of a building, involving demolition and replacement, where the proposal would be larger in terms of any of gross floorspace, building footprint or visual impact than the building being replaced;

- 5. the extension of a dwelling, where the proposal:
 - a. is not subservient to the existing building in terms of design and scale;
 - b. is not designed appropriately relative to existing buildings and its context;c. having regard to its planning history,
 - c. having regard to its planning history, disproportionately increases the size of the building in terms of any of its gross floorspace, building footprint or visual impact.' ".

DEPUTY J.H. YOUNG OF ST. BRELADE

REPORT

For decades, St. Brelade's Bay has been recognised as one of the most beautiful bays in Jersey. The south-facing land behind the sandy foreshore of sand dunes and coastal plain is completely enclosed by the steep wooded escarpment to the north and the coastal national park to the east and west.

Some early residential development in the bay took place during the 1920s and 1930s. After the occupation, the post-war tourism expansion saw the development of large hotels right on the shoreline damaging the bay from over-development. There was an urgent need for car parking and other support infrastructure. This prompted the States to bring forward the Barrett Plan in 1963, which proposed that land on the shoreline should be used as open space.

This plan was rejected, but in 1968 the States approved the St. Brelade's Bay Plan, which limited the further extension of hotels and residential development. For 20 years this plan succeeded in preventing new development. A copy of this plan is included in the 1968 Report which was an Appendix to the 2011 amendment to the Island Plan lodged by former Deputy Jeune (see Appendix 2).

The 1987 Island Plan further protected the bay by introducing the green backdrop zone into the bay. Development was permitted in this zone, provided the landscape remained prominent. The shoreline zone in the bay was also established to protect open views and public access. Both zones exist today, and are still the main planning tools we have to conserve the character of the bay and to prevent over-development.

In 1989 the Island Development Committee ("IDC") set up a new study group to secure environmental improvements in the bay, and adopted a plan to take advantage of the opportunities for future improvements and guide development decisions.

In 2002 the revised Island Plan consolidated this work, but no new actions were introduced. In 2011, former Deputy Jeune successfully proposed an amendment to the plan (see Appendix 2), which introduced a requirement for updated supplementary planning guidance because of the pressures on the bay. This was incorporated into the 2011 Island Plan.

The 2011 Island Plan included a commitment to a more detailed planning framework for the bay: "particularly the defined built up area including those parts of the built up area within the green backdrop and shoreline zones to ensure that the redevelopment and redevelopment of existing buildings in particular is sympathetic to its context and does not detract from the visual amenity of the bay and the public enjoyment of it."

Unfortunately, as at May 2014, neither this development framework nor supplementary planning guidance have been produced or commenced, and the pressures from speculative redevelopment of the bay have further increased a recent decision to approve a single residential property of some 14,000 square feet.

As well as development pressure, there is another reason for strengthening the policy in this review .The 2011 Plan put in place the Coastal National Park, which includes most of our spectacular coasts where little or no development had taken place. This policy affords all the coastline going westwards from west of St. Brelade, St. Ouen's Bay, the north and east coast, around to Gorey. These coasts of outstanding landscape character are given the highest level of protection our planning regime can afford. Because there has been over-development of existing properties in this zone leading to strongly negative public reaction, the Minister is now proposing to introduce objectives measures. The Minister's proposed change will limit the replacement of existing properties within the Coastal National Park and Green Zone to the existing footprint and floor area of the building being replaced.

The remaining part of the coastline was assigned into the built-up areas, including a substantial part of St. Brelade's Bay. The new restrictions proposed by then Minister on the Coastal National Park will succeed in this zone, but it will have effect of intensifying the damaging trend towards acquisition of modest dwellings occupying coastal sites in the shoreline zone and their replacement with very much larger properties, and will intensify the development and occupation, especially in St. Brelade's Bay. Current policies for this built-up zone area already encourage high-density development. Pressures on St. Brelade's Bay are certain to increase.

A recent planning decision for a property in the bay have led to significant public concern, and calls for the Island Plan's policies for the bay to be strengthened to prevent over-development and damaging changes to the character of the bay.

Because the Minister is now proposing to introduce objectives measures which limit the replacement of existing properties within the Coastal National Park and Green Zone to the existing footprint and floor area of the building being replaced, the pressures are likely to increase on St. Brelade's Bay.

On 29th April 2014, in response to concerns, I held a public meeting at St. Brelade's parish hall to hear the views of residents. The meeting was attended by planning officers and over 80 members of the public, including residents. There was unanimous support for action to progress the local development plan for the bay, and a volunteer parish group was reformed to work with planning professionals. It is essential this work is supported by professional resources, either by planning officers or by consultancy requiring funding.

In his reply to my oral question on 29th April 2014, the Minister indicated his willingness to consider providing professional and or financial support to carry out this work. In a subsequent meeting with him, the Minister will need to agree the scope of the project and the parish formal recognition of the Local Development Plan project confirmed. This project is likely to take between 8 and 12 months to complete. It is hoped that this will be confirmed by the time of the debate on my amendment. Until the Local Development Plan is completed, the Minister will be unable to issue supplementary planning guidance to relieve development pressures.

The public meeting on 29th April 2014 overwhelmingly supported calls for a strengthening of the policies for the bay to prevent over-development and conserve the character of the bay. My follow-up meeting with the planning officers and Minister on 30th April identified that the best way this could be achieved would be to strengthen the shoreline zone policy for St. Brelade's Bay.

The change proposed is to adopt the same policy change in the shoreline zone of the built zone by imposing a restriction on the size of extensions to existing buildings and replacement buildings permitted, as the Minister is now proposing to do in the Coastal National Park. My amendment provides the required objective criteria for determining

planning applications. Development control decisions which have already been made will be unaffected by the change in policy I am proposing.

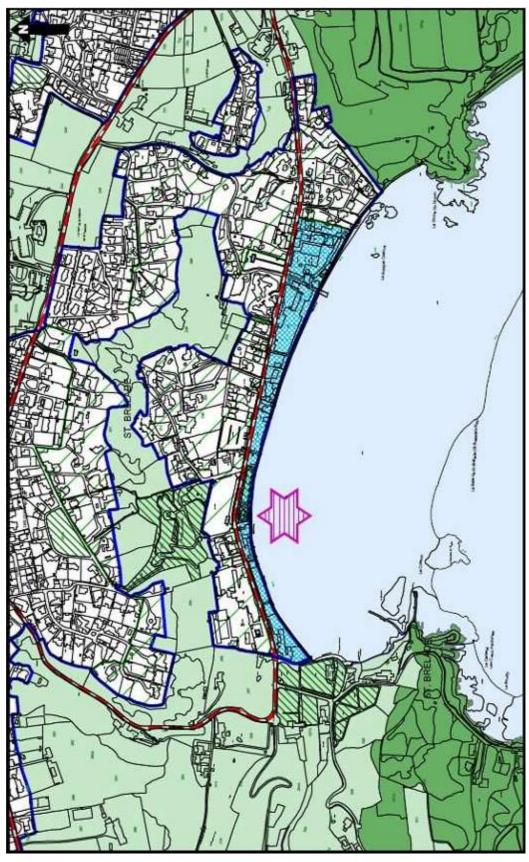
Although the shoreline zone also extends to other built-up areas, e.g. in St. Aubin's Bay and Grouville Bay where the same considerations will apply, I have limited my amendment to the section of shoreline zone in St. Brelade's Bay, since the public meeting confirmed that area.

My amendment offers a stronger policy. It includes a new objective measure which meets the criteria for a robust and workable planning policy, allowing change to happen, but managing it to prevent over-development. The policy sits squarely within the purpose of the Planning Law, i.e. to keep Jersey coasts in its natural state. I hope that the Minister will accept the amendment and members will adopt it as part of the amendments to the Island Plan 2011.

Financial and manpower implications

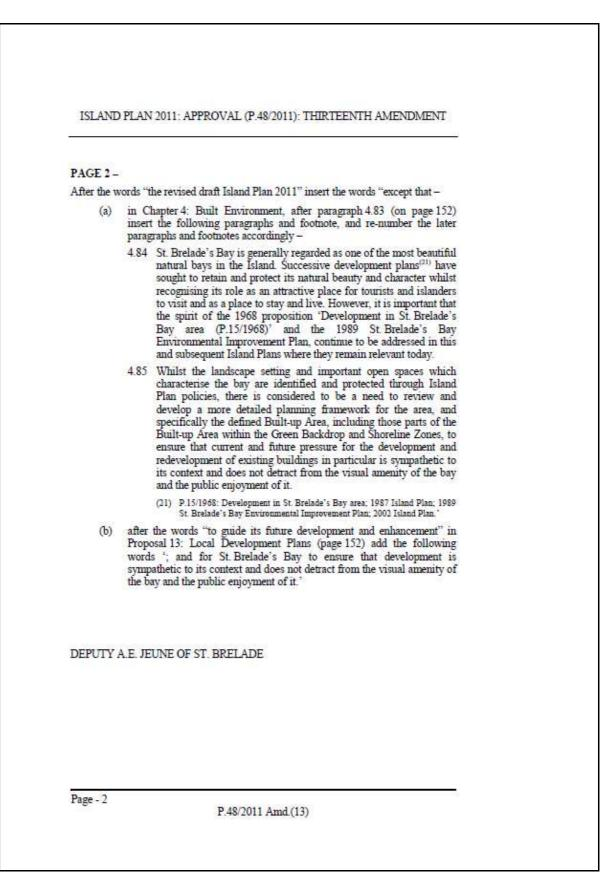
There are no resource implications from the amendment to Policy BE4 for the shoreline zone; however, I have been advised that the Department's ability to produce the Local Development Plan for St. Brelade's Bay within the resources of the Department of the Environment will be reviewed by the Minister for Planning and Environment in partnership with the parochial authority. If the Department resources are insufficient, the Minister will consider providing financial support. If this should become necessary, my estimate this cost is between $\pounds 25,000 - \pounds 40,000$. Additional funding of $\pounds 100,000$ was provided to the Department as a result of my amendment to the MTFP for 2012 - 2014. I would request that this work be given priority by the Minister.

APPENDIX 1



٦

	STATES OF JERS	EY
	LAND PLAN 2011: APP	
(P.48/20)11): THIRTEENTH AN	IENDMEN'
(P.48/20)11): THIRTEENTH AN Lodged au Greffe on 21st April 201 by Deputy A.E. Jeune of St. Brelad	
(P.48/20		



REPORT

This amendment is brought with the support of the Connétable of St. Brelade and Deputies S. Power and M. Tadier of St. Brelade.

St. Brelade's Bay is arguably the premier bay in the Island for families, both for Islanders and visitors alike. Over the past 40 years there has been some sympathetic development, but currently there are concerns amongst Parishioners about the degree and mass of the recent and proposed developments in the Bay area.

There have been concerns about the degree of development in the Bay area since 1968. The first on record is the proposition brought by the Island Development Committee ("IDC") in 1968. This is recorded as in the document in Appendix 1 (attached). At this time there is no record as to the subsequent follow-up to this proposition. Conventional wisdom is that it was absorbed into the Island Plans, but this is by no means certain.

After the Great Storm in 1987, a working group was formed in order to develop a plan to improve the Bay area. This was completed in 1989 and is attached as Appendix 2. Whilst this Plan was concerned with making improvements to accommodate the large numbers of coaches which were still visiting the Bay, many of the improvements were sensible and some have, in essence, been made. For example, the St. Brelade's Bay Hotel gardens have replaced the scruffy car park and the Oyster Bar and Crab Shack have improved the old café area.

What is quite obvious is that previous Assemblies considered that the St. Brelade's Bay area was special and that there should be care and sensitivity in its development.

In fact, on 2nd November 1982 it was necessary for the IDC to bring a proposition to the Assembly in order to give planning permission for a small bungalow in the Bay. The Minutes of the Assembly state:

St. Brelade's Plan: exception.

THE STATES, adopting a Proposition of the Island Development Committee, authorised that Committee to permit the development of one bungalow in the garden of Le Houmet, Mont Sohier, St. Brelade's Bay, as shown on Drawing No. 12.131.1 as an exception to the terms of the Act of the States, dated 30th April, 1968 which granted approval to the St. Brelade's Bay Plan.

We undertook research into the Island Plan 2002 in order to identify which tenets of P.15/1968 were subsumed into the Island Plan. (Appendix 2)

In the development proposals approved as part of P.15/1968 there were a number of main points -

- to approve the limited development of existing hotels in the area of St. Brelade's Bay;
- (b) to agree that no other commercial development, with the exception of outdoor recreational facilities be permitted;

Page - 3

(c)	to approve residential development consisting of up to eight quality dwellings to be sited approximately in the position shown on layout plan No. SBB.2.03;
(d)	to agree that, apart from the dwellings recommended in paragraph (c), no other residential development be permitted in the area of the Bay, except for limited extensions to existing dwellings and the reconstruction of existing unsatisfactory dwellings to broadly the same size and to reflect the character of the neighbourhood.
The w	vork done was as follows –
the 20 were 1	2002 Island Plan ("the Island Plan") as on the States website, the Final Draft of 002 Island Plan and the St. Brelade's Bay Plan in P.15/1968 ("the Bay Plan") reviewed. It appeared that certain of the information on the States website differs the Final Draft; in particular Section 8 (Housing) and Section 11 (Tourism).
items	Report, direct quotes from the Island Plan are in italics and comments and/or of particular note are in bold; references to (a), (b), (c), and (d) are to the points in the paragraph above (P.15/1968).
In sur	nmary –
1	The inclusion of other Development Plans in the Island Plan would indicate that the St. Brelade's Bay Plan in P.15/1968("the Bay Plan") may have been discussed.
2	St. Brelade's Bay as an area is not defined and delimited which might be of use.
3.	There is limitation of development within St. Brelade's Bay with different zones offering different degrees of protection.
4.	. Various Policies are referred to in the Report and should be read in their entirety.
5.	With direct reference to the numbering in the Bay Plan it appears that (a), (b) and (d) are incorporated to a certain extent (see Report) but (c) is not.
the B	in the Bay Plan, limited extension of existing hotels is agreed and at point (b) of ay Plan no other commercial development is agreed. I have not found reference omplete ban of any further commercial development in the Island Plan.
attach	(c) approves 8 specific sites for residential development as shown on the map red to the Bay Plan, and again I have found no reference to these within the Plan.
very f	uld also be noted that the Planning Department were unaware of P.15/1968 and few were aware of the 1989 St. Brelade's Bay Environmental Improvement Plan questioned. It would seem that point (1) of the conclusions may be open to ion.
	ecent spate of developments in the Bay suggests that there should be a coherent for development in the Bay rather than the current piecemeal proposals.

Preservation of historic buildings has depended on the actions of a few individuals rather than a comprehensive inventory of the Bay and identification of valuable buildings. The combination of both P.15/1968 and the 1989 Plan are effectively a well-researched Development Plan for the Bay.

The recent applications to Planning are for buildings of a scale and mass completely disproportionate to the context of the Bay and to the existing buildings. Continuation of this scale of development would be detrimental to the area and detract from the enjoyment of the Bay for Islanders and visitors alike.

It is for these reasons that we are bringing this amendment to request the Minister for Planning and Environment to include the principles of the St Brelade's Bay Development Plan set out in P.15/1968 and the St Brelade's Bay Environmental Improvement Plan of 1989 in the Island Plan 2011.

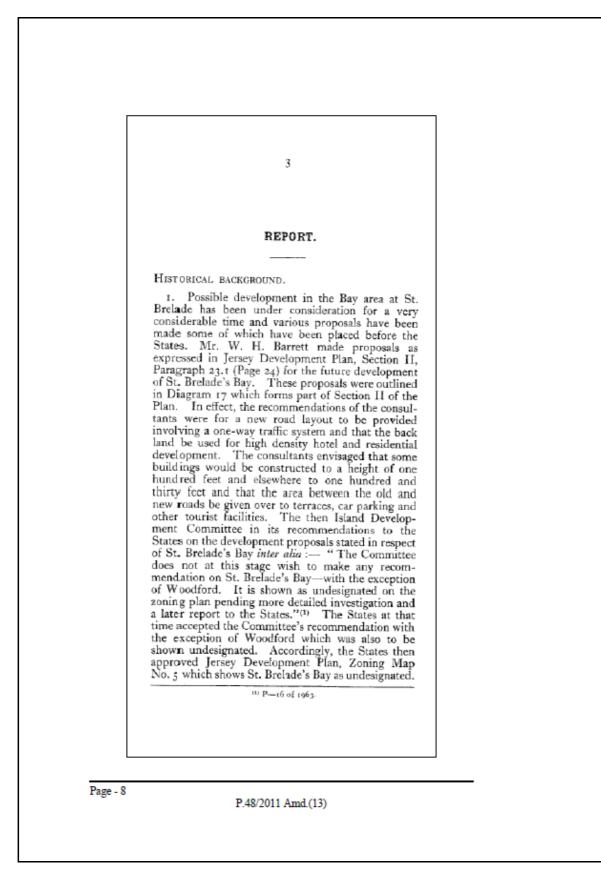
Financial and manpower implications

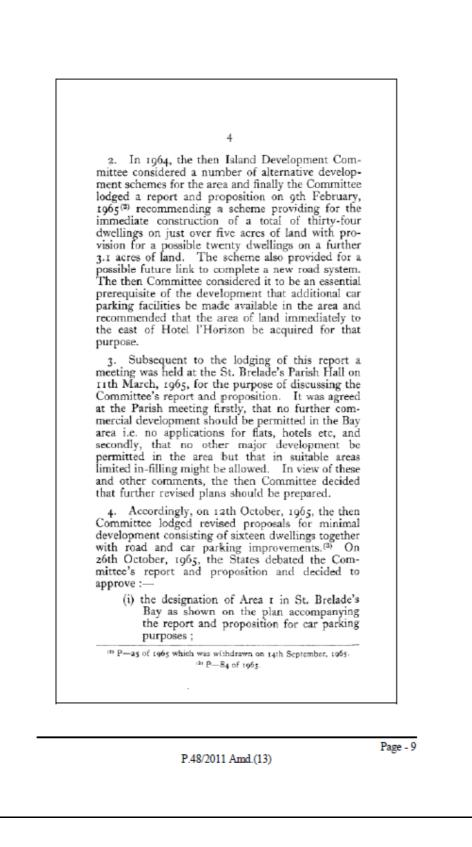
The ability for this work to be resourced from within the resources of the Department of the Environment will be reviewed by the Minister for Planning and Environment, in partnership with other key stakeholders such as the parochial authorities, during the Plan period.

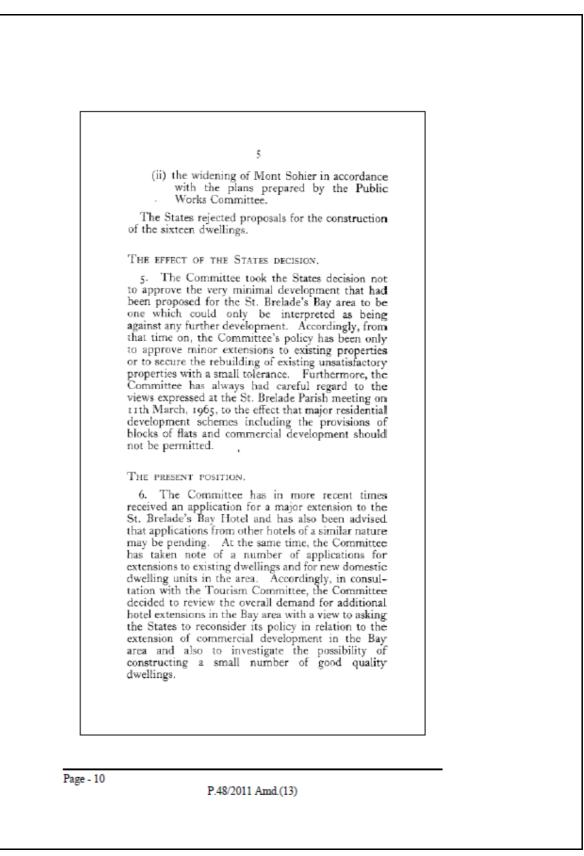
Page - 5

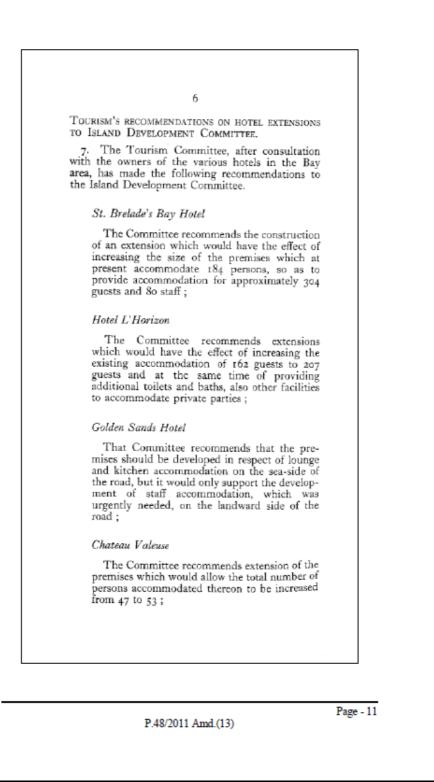
APPENDIX 1 ACT, DATED 5th MARCH, 1968, AND REPORT OF THE ISLAND DEVELOPMENT COMMITTEE **REGARDING DEVELOPMENT PROPOSALS IN** THE ST. BRELADE'S BAY AREA, TOGETHER WITH A PROPOSITION RELATIVE THERETO. Presented to the States by Deputy M. Letto of St. Lawrence, President of the Island Development Committee. Lodged au Greffe on 12th March, 1968. BIGWOODS PRINTERS LIMITED, STATES' PRINTERS. 1968. P-15 250-70/2/9/5(2) Price : Ten Pance. Page - 6 P.48/2011 Amd.(13)

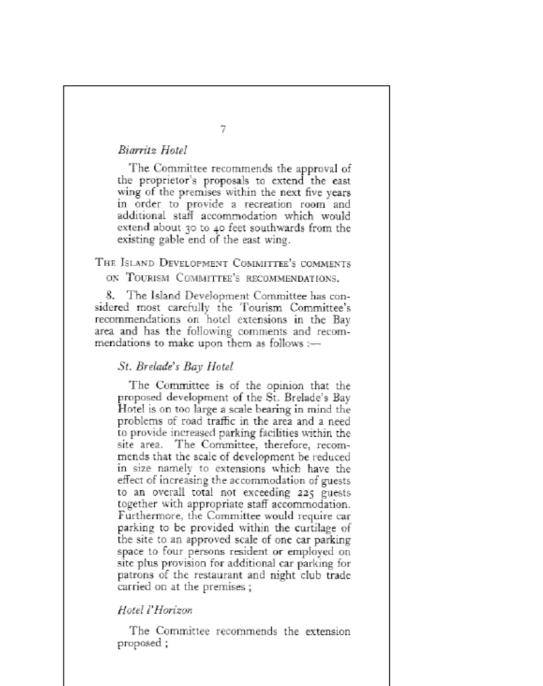
2 ISLAND DEVELOPMENT COMMITTEE. 5th March, 1968. THE COMMITTEE, with reference to its Act No. 34 dated 7th February, 1968, received a draft report and proposition prepared by the Chief Executive Officer concerning development proposals in the St. Brelade's Bay area. The Committee approved the said report and proposition, together with a layout plan number SBB.2.03, and requested the President to present them to the States. A. D. LE BROCQ, Greffier of the States. Page - 7 P.48/2011 Amd.(13)



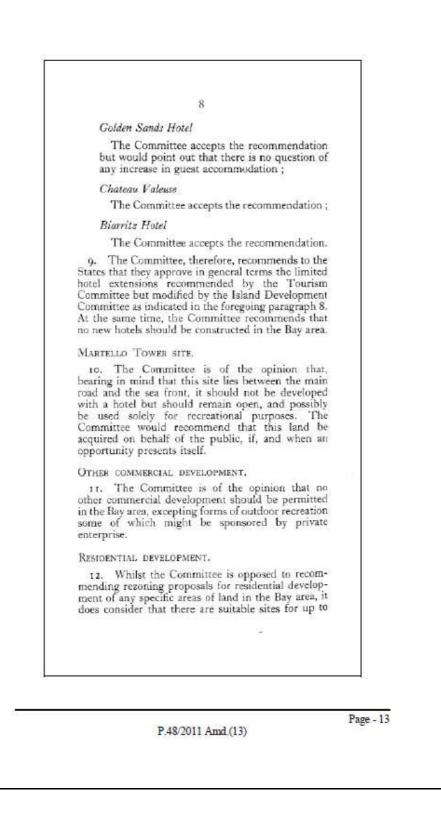


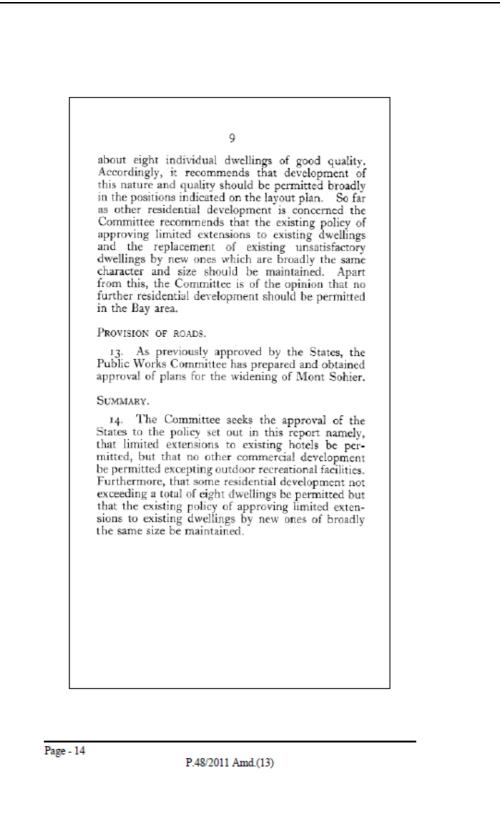




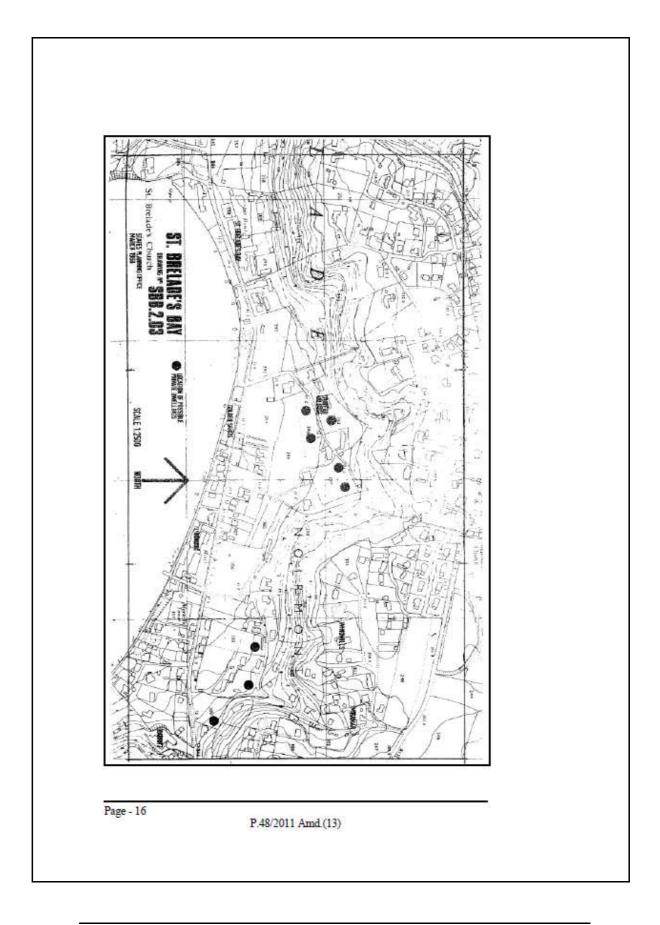


Page - 12





10	
PROPOSITION.	
THE STATES are asked to decide whether they are of opinion-	
 (a) to approve the limited development of existing hotels in the area of St. Brelade's Bay; 	
 (b) to agree that no other commercial develop- ment, with the exception of outdoor recreational facilities, be permitted; 	
(c) to approve residential development con- sisting of up to eight good quality dwellings to be sited approximately in the position shown on layout plan No. SBB.2.03;	
(d) to agree that, apart from the dwellings recommended in paragraph (c), no other residential development be permitted in the area of the Bay, except for limited exten- sions to existing dwellings and the re- construction of existing unsatisfactory dwellings to broadly the same size and to reflect the character of the neighbourhood.	
Island Development Committee.	
]
P.48/2011 Amd.(13)	Page - 15



APPENDIX 2

Page - 17

REPORT ON ST. BRELADE'S BAY

Conclusions:

- The inclusion of other Development Plans in the Island Plan would indicate that the St. Brelade's Bay Plan in P.15/1968 ("the Bay Plan") could have been discussed.
- St. Brelade's Bay as an area is not defined and delimited which might be of use.
- There is limitation of development within St. Brelade's Bay with different zones offering different degrees of protection.
- Various Policies are referred to in the Report and should be read in their entirety.
- With direct reference to the numbering in the Bay Plan it appears that (a), (b) and (d) are incorporated to a certain extent (see Report) but (c) is not.
- At (a) in the Bay Plan limited extension of existing hotels is agreed and at point (b) of the Bay Plan no other commercial development is agreed. I have not found reference to a complete ban of any further commercial development in the Island Plan.
- Point (c) approves 8 specific sites for residential development as shown on the map attached to the Bay Plan, and again I have found no reference to these within the Island Plan.

Methodology

To compile the Report I reviewed the 2002 Island Plan ("the Island Plan") as on the States website, the Final Draft of the 2002 Island Plan and the St. Brelade's Bay Plan ("the Bay Plan"). It appears that certain of the information on the States website differs to the Final Draft, in particular Section 8 (Housing) and Section 11 (Tourism). In addition, the Proposal Map found on the website shows a Coastal National Park which is not on the draft Proposal Map.

In the Report, direct quotes from the Island Plan are in italics and my comments and/or items of particular note are in bold.

1. The 1968 St. Brelade's Bay Plan P.15/1968 ("the Bay Plan")

I can find no mention of the actual Bay Plan in the 2002 Island Plan ("the Island Plan"). Whether the Bay Plan was forgotten/ignored or discussed at all is, therefore, uncertain, but within the Island Plan there is reference to other development plans that were discussed and/or adopted. There is also reference to guidance notes referred to in Appendix 2.

Sections supporting the inclusion of any existing plans -

3.2 – outlines the broad aims of the Island Plan and at bullet point 4 states that one of the aims "is to ensure land-use planning is approached in a positive, corporate manner, by translating the strategic aims and objectives of the States of jersey (as found in the Strategic Policy reviews, the States' Environmental Charter, international commitments and other relevant documents) into a Plan...";

4.5 - refers to publishing Guidance Notes and refers to those in the Appendix;

5.51 - St. Ouen's Bay Framework adopted;

6.51 - approval given to St. Mary's and St. Martin's Plans Ref. Policy B7;

7.31 - St. Ouen's Bay Framework taken into account;

8.125 - reference to Planning Policy Advice Notes; and

9.14 - mention of St. Martin's Village Conservation and Development Plan.

2. St. Brelade's Bay ("the Bay")

The Bay Plan does not define exactly what constitutes St. Brelade's Bay in terms of planning. Clarification of this might be useful.

The Final Draft of the 2002 Island's Proposal Map and the Map which is on the States website ('website Map') appear to differ, in that the latter has a Coastal Management Zone. The Bay is categorised in the 2002 Plan as follows –

- (a) An Urban Settlement;
- (b) Countryside Character and Planning Zones comprising -
 - (i) A Zone of Outstanding Character;
 - (ii) A Green Zone;
 - (iii) Countryside Zone;
- (c) A Backdrop Green Zone;
- (d) A Tourist Destination Area;
- (e) Area with Important Open Space; and
- (f) Coastal Management Zone (from website Map).

The above Zones/Areas each provide a certain degree of protection and/or control in terms of development in the Bay area to which they apply.

Page - 18

3. Urban Development (under Section 3)

3.2.1 - 3.22 discuss urban settlements classing St. Brelade's Bay as such.

3.2.2 states (in terms of future development) that "St Aubin, St Brelade's Bay and Gorey are limited in their capacity because of their historic character and coastal setting".

Potentially inferring limited development but not restricting it as in the Bay Plan at (c) to 8 specific sites.

4. Countryside Character Areas and Planning Zones (under Section 5)

Table 5.2 in the 2002 Plan identifies the Countryside Character Areas and Planning Zones.

St. Brelade's Bay is in the Zone of Outstanding Character as a bay with intertidal flats and reefs;

St. Brelade's Valleys are in the Green Zone as Enclosed Valleys; and

South-West Headland (St. Brelade) is in the Countryside Zone as Interior Agricultural Land.

Reference is made to a report "Jersey Island Plan Review: Countryside Character Appraisal 1998 and the levels of protection in the appraisal have been translated into the above three planning zones. (See 5.34)

5. Zone of Outstanding Character ("the OC Zone")

The highest level of protection is given to the OC Zone in Policy C4 – Zone of Outstanding Character and "all proposals will be subject to rigorous examination of their environmental implications ..." and "will require an Environmental Impact Assessment to be carried out for any development likely to have a significant effect on the environment."

Various other points under C4 include -

- (i) proposal for redevelopment of existing residential properties in this zone will only be permitted where they are within the same or lesser footprint of the existing dwelling where any such proposal makes a positive contribution to the character of the area and where it is in accordance with other principles and policies of the Plan;
- a presumption against the redevelopment of existing non-residential buildings for residential and other use in this zone with mention of exceptions, etc. and the provisos thereof;

P.48/2011 Amd.(13)

Page - 19

Page - 26

extensions to existing buildings not normally permitted and other developments strongly resisted unless they are proven to be in the Island interest. (See (d) of Plan though "strongly resisted" not same as no development.)

Reference is made to the OC Zone in Policy C12 – Tourism and Recreation Support Facilities in the Countryside states that "There is a presumption against the provision of tourism and recreation support facilities in the Zone except for minor improvements to enhance public enjoyment of the coast and countryside."

6. Green Zone

Policy C5 – Green Zone deals with developments in this zone and states, inter alia, "proposals for new development which must occur outside the built up area will only be permitted in the Green Zone where it is demonstrated that there are no suitable alternative sites available in the Countryside Zone" An Environmental Impact Assessment may be required.

7. Countryside Zone

Policy C6 – Countryside Zone states that "The area outside the Zone of Outstanding Character, the Green Zone and the built up area is designated the Countryside Zone. This zone will be given a high level of protection and there will be a general presumption against all forms of new development for whatever purpose." It goes on to say, however, that "the Planning and Environment Committee recognise that within this zone there are many buildings and established uses and that to preclude any development would be unreasonable." Then follows a list of types allowed and/or criteria and provisos allowing extensions, etc.

Part (d) of the Bay Plan allows for limited extensions to existing dwellings and reconstruction of existing unsatisfactory dwellings to broadly the same size and to reflect the character of the neighbourhood" but does not permit any other dwellings apart from the 8 in part (c) of the Bay Plan.

8. Green Backdrop Zone (Section 6)

The Green Backdrop Zone is defined in 6.65/6.66 and Policy BE-10 the Green Backdrop Zone and includes part of St. Brelade's Bay. Its aim is to ensure that any proposed development within this zone conserves the landscape backdrop to urban areas through careful siting, the design, retention of existing trees and the use of appropriate planting. It is acknowledged at 6.66 that greater resolve in its application is needed than has been applied in the past.

The Bay Plan at (c) approved residential development of up to 8 dwellings as sited on layout plan No. SBB.2.03. Not clear what the basis of the siting of these sites was without further information but the Zones at 5, 6, 7 & 8 all have some limitations on development.

Page - 20

9. Shoreline Zone (Section 6)

Defined in 6.67/6.68 and Policy BE-11 Shoreline Zone and includes part of St Brelade's Bay. Within this zone, inter alia, there is a presumption against new buildings or extensions to existing buildings where such development will fill gaps or obstruct public views to the foreshore or the sea.

10. Tourist Destination Area (Section 11)

11.25 defines St. Brelade's Bay as a Tourist Destination Area – precise boundaries to be defined by the Tourist Committee. Presumably these have been defined somewhere – the Proposals Map not particularly helpful showing just a large star somewhere in St. Brelade's Bay.

Policy TR1 - Development of New Tourist Accommodation states -

"In the Countryside Zone and the Green Zone, extensions to existing tourist accommodation or the conversion of existing buildings will normally be permitted where the proposed development satisfies the above criteria" (i.e. within TR1) and "there is a presumption against new and the extension of existing accommodation in the Zone of Outstanding Character."

The Plan at (a) approved the limited development of existing hotels in the area of St. Brelade's Bay; and

The Plan at (d) inter alia "...permitted limited extensions of the existing dwellings and the reconstruction of existing unsatisfactory dwellings to broadly the same size and to reflect the character of the neighbourhood".

Policy TR2 - Tourist Destination Areas states at bullet point 4 that -

"there is a presumption against the change of use of a property from tourist accommodation or a tourism support property to a non-tourist related use provided the existing use remains viable" (Zanzibar?)

Furthermore, proposals for new tourist accommodation and support facilities will normally be permitted in a Tourist Destination Area with certain provisos under TR2 (see below).

Policy TR3 – New or Extended Tourism and Cultural Attractions discusses that these are normally permitted in the Countryside and Green Zone within the criteria in TR3 and with certain provisos. There is, however, a presumption against such development in the OC Zone.

The Bay Plan at (a) approved limited development of existing hotels in the area of St. Brelade's Bay.

TR5 - Development of Recreation Resources states that -

"there is a presumption against the development of recreational resources in the Zone of Outstanding Character except for minor improvements to enhance

Page - 21

public enjoyment of the coast and the countryside." But "Proposals for the development of recreation resources will normally be permitted" provided the criteria in TR5 is followed.

The Plan at (b) stated that "no other commercial development, with the exception of outdoor recreational facilities, be permitted."

11. Area with Important Open Space (Section 6)

An area within St. Brelade's Bay is shown on as an Important Open Space. These fall under Policy BE8 which states -

"that there will be a presumption against the loss of important open spaces as designated on the Island and Town Proposals Map."

12. Coastal Zone Management (Section 7)

Mentioned at 7.21–7.22 and Policy M2 Coastal Zone Management Strategy and shown on the website Map. I am not clear to what extent this has been adopted and/or addressed but a Coastal Management Park is shown on the website Map.

13. General Policies (Section 4)

G15 - Replacement Buildings and G5 - Environmental Impact Assessments.

Dated 19th December 2010

Page - 22